

DATA SHEET

SPx Viewer-3D



Key Features:


- · Windows or Linux support
- · Underlay map display
- Terrain display
- SPx input
- ASTERIX input
- AIS input
- ADS-B input
- Tracks symbology for primary, secondary and fused tracks, AIS and ADS-B tracks
- · Plan-Position Indicator (PPI) view
- Range-Height Indicator (RHI) view
- 3D view
- Track table
- Track monitor with history graph display
- RHI and 3D position information shown on PPI view
- Programmable track source colours
- Follow or view from selected track in 3D view

Benefits:

- Simple-to-use, multi-view track display
- · Works with a wide range of track formats
- · Extensible to other track formats
- · Intuitive user interface

SPx Viewer-3D is a software application for Windows or Linux that proves a 3D visualisation of radar track reports arriving in SPx or ASTERIX format, as well as AIS and ADS-B messages. The software provides 2D PPI and RHI views and also a 3D view of track reports. The user may manipulate the viewpoint to observe the tracks and history trails from any angle.

SPx Viewer-3D receives track reports over a network interface and displays the track symbol as an overlay to a map or rendered terrain. Track history is shown as a sequence of trail dots, a track vector shows the estimated direction and speed of travel of the track and optional display of additional track details, such as track name and height. A typical application of the viewer is to show radar tracks from 2D or 3D radars, along with AIS and ADS-B information.



Input Tracks

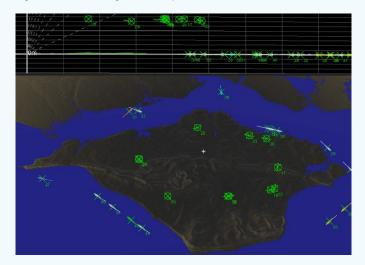
Track input formats and sources include SPx, ASTERIX, AIS and ADS-B. SPx Viewer-3D supports multiple sources of the same track type.

Each track source has a unique IP address and port and any permutation and combination of supported radar track sources can be displayed; for example SPx track reports from a primary radar video, SPx track reports from a secondary IFF radar video, and ADS-B messages.

Proprietary and legacy track input formats, such as NMEA, YLC and GeoJSON, may be supported via Cambridge Pixel's SPx Track Manager product.

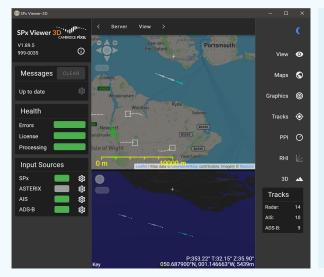
Visualisation

On Windows, SPx Viewer-3D is a standard Windows application and on Linux, the application is a server with a browser-based user interface. The application provides an intuitive display of the tracks and local terrain, allowing the user to change the viewpoint in real-time.



DATA SHEET





Specifications

Platform: Windows 10 (or later version) and Linux

Configuration: Configuration file read at start-up

Application or browser-based user interface

Track Inputs: SPx, ASTERIX, AIS or ADS-B

> ASTERIX CAT-1 (with CAT-2) CAT-10, CAT-48 (with CAT-34), CAT-20, CAT-62

AIS input: NMEA-0183

ADS-B input: CAT-21, KAL, AVR, BEAST, AIRNAV,

FR24

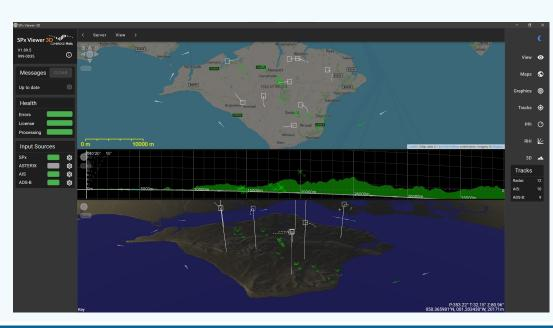
Display: PPI display - shows 2D view with maps and charts. RHI display - Range Height Indicator view, shows 2D cross-section of terrain and track positioning.

3D display - shows 3D-projected terrain with tracks

mapped in 3D.

Chrome, Safari, Edge, Firefox **Browsers Supported:**





For more information, please contact:



Cambridge Pixel Ltd New Cambridge House Litlington, Royston Herts SG8 0SS

+44 (0) 1763 852749 enquiries@cambridgepixel.com www.cambridgepixel.com